Apps for the Field

esri

Jeff Shaner

Apps for the Field





ArcGIS for Desktop



Integrate Work Management

Use a Geographic Approach to Planning

ArcGIS for Desktop

Field Operations Mavigate

PLAN

NONITOR

Workforce for ArcGIS

Dispatcher Assigns Work



ArcGIS for Desktop

PLAN

NONITOR

CAPTURE

Field

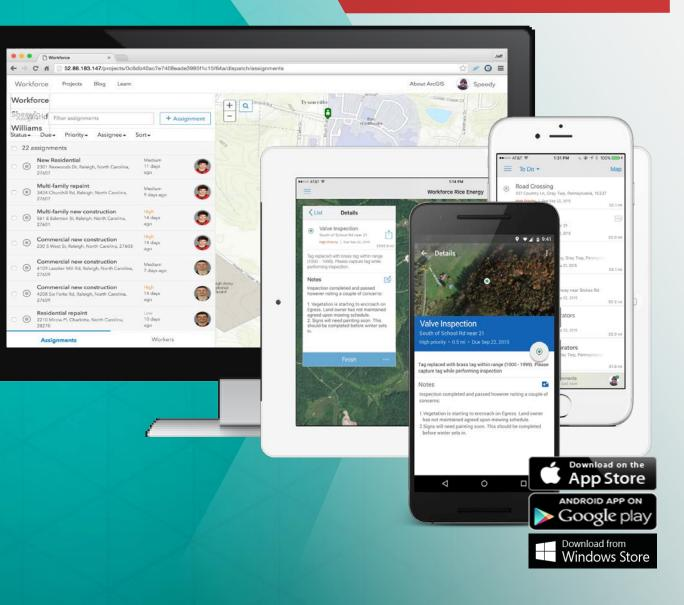
Operations

NAVIGATE

Workforce for ArcGIS

- Field workforce optimization
- Efficiently plan and assign work
- Receive assignments and report status from the field

Planned release: July 2016



Navigator for ArcGIS

3.52 PW

Summary

Start Nevigation

7 W 39% 🖬

Edi

4

1.5

aties.



Get to the location of their field work

Navigator for ArcGIS

- Premium App
- Includes Street Map Data
- Customize the map*
- Works fully offline
- Fully Integrated with other ArcGIS Apps

Version 2.0 Planned release: July 2016



Collector for ArcGIS



Conduct Asset Inventory Inspect and Maintain data

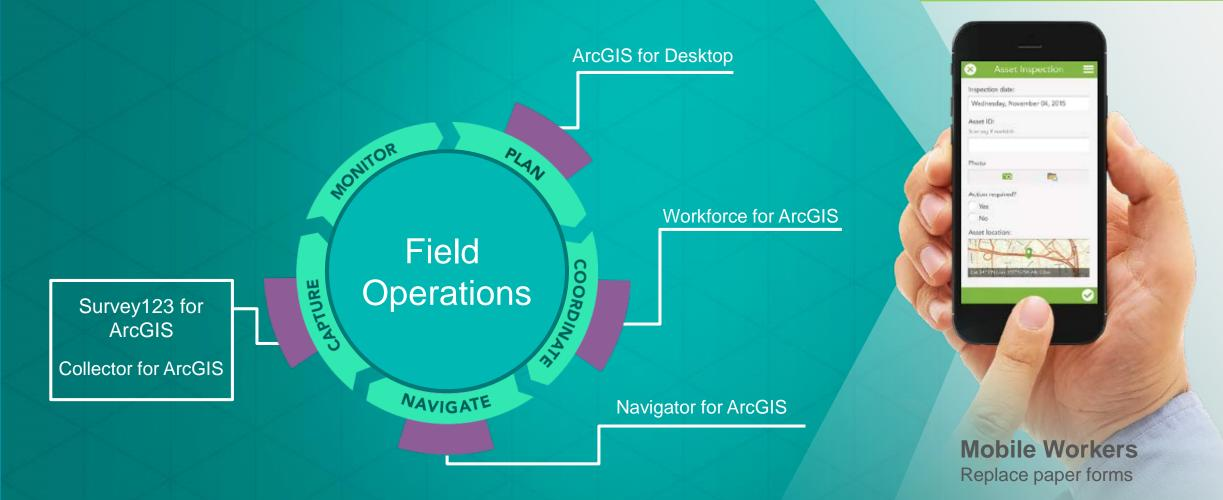
Collector for ArcGIS

- Map-centric Field Data Collection
- Capture Features, Related Data and Photos
- Integrates with your Enterprise GIS
- Use Integrated or External GNSS Receivers*
- Attach Accuracy Data to Your GIS Features*

Version 10.4 Planned release: July 2016



Survey123 for ArcGIS

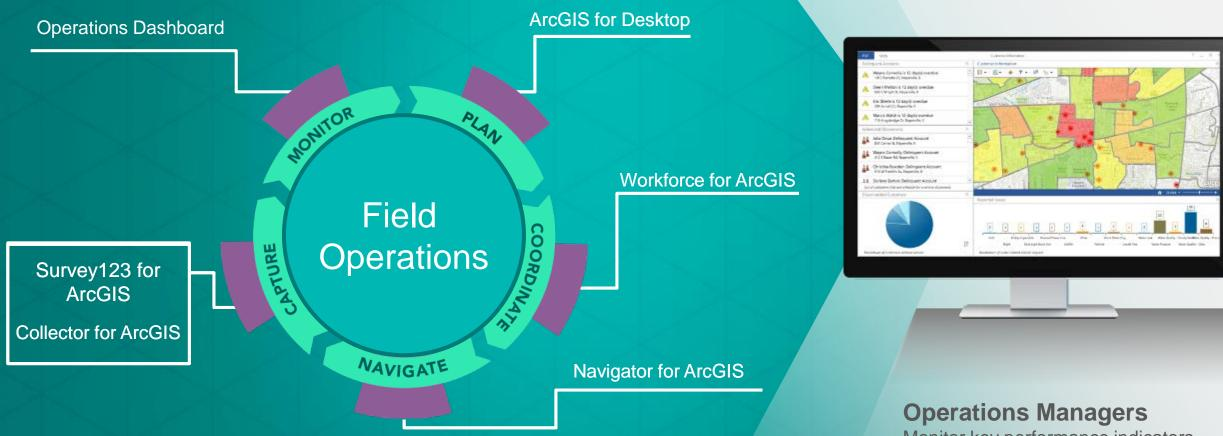


- Form-centric Field Data Collection
- Design powerful surveys
- Publish forms as services in ArcGIS platform
- Analyze answers from the field

Version 1.0 Just Released!



Operations Dashboard



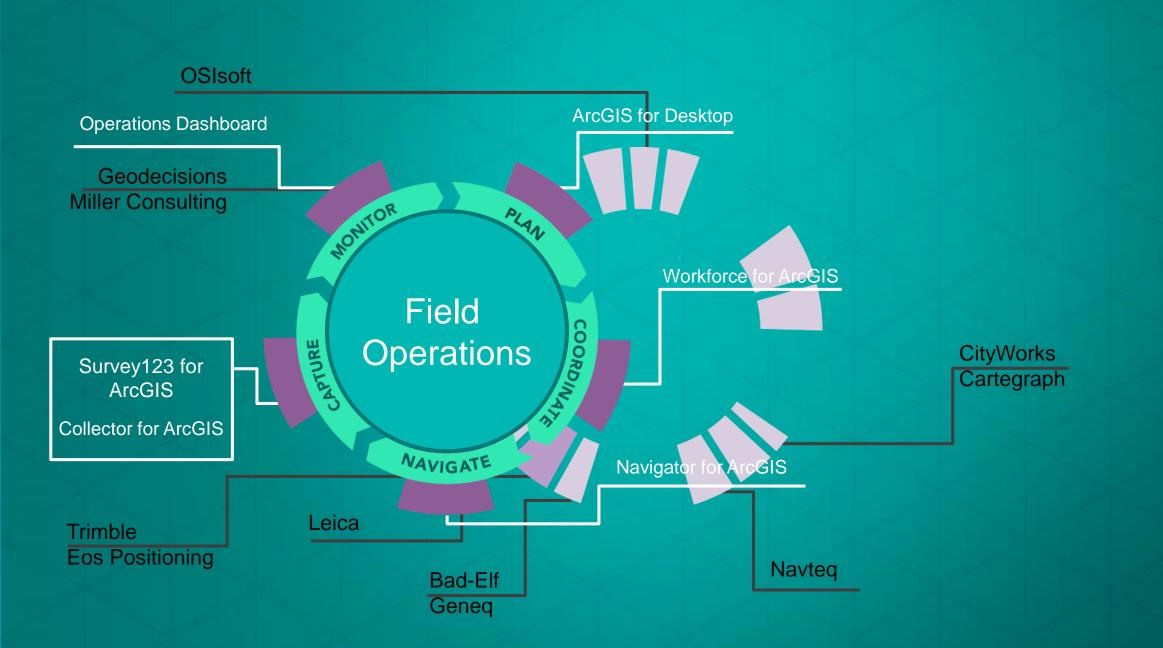
Monitor key performance indicators

Operations Dashboard

- Real-time Monitoring
- Key Performance Indicators
- Author in the browser*
- Smart mapping, new layer types*
- Improved Charting*







Thank You

UC

esri