QUALITY. VALUE. ECONOMIC GROWTH. www.miamidade.gov/water

 \bigcirc

0

MIAMIDADE

COUNTY

November 9, 2017

WHAT IS IT?

WASD-WAZE NOTIFIER IS A NATIONALLY RECOGNIZED, AWARD-WINNING PROGRAM IMPLEMENTED BY MIAMI-DADE WATER AND SEWER DEPARTMENT (WASD). INSPECTORS OTHER FIELD STAFF SUBMIT WAZE TICKETS AT CONSTRUCTIONS SITES TO HELP MINIMIZE TRAFFIC CONGESTION ASSOCIATED WITH THEIR \$13.5B CIP, INCREASE IN DEVELOPMENT PROJECTS REQUIRING UTILITY CONSTRUCTION, AND TO MINE WAZE DATA TO HELP UPDATE INTERNAL DEPARTMENTAL CONSTRUCTION JOB REPORTS, IMPROVE DATA QUALITY CONTROL, RESEARCH, AND ANALYSIS.

AWARDS

- Public Technology Institute (PTI) Award 2017
- National Association Of Counties (NACO) Award 2017
- Determined by NACO to meet the high criteria of the organization's 100 Brilliant Ideas at Work initiative.

2

0

WAZE AND MIAMI-DADE PARTNERSHIP

- Connected Citizens Program (CCP) –
 June 30, 2016
- Public Works & Transit
 - Broken traffic signals
 - Broken buses
- WASD
 - CIP, Donations, Maintenance/Repairs
 - Road Closures
 - Lane Closures
 - Construction Activity
 - Spills
 - Miscellaneous



Media Contact:

Carolina del Busto carolina@miamidade.gov 786-469-5365

Miami-Dade is the first County in Florida to join Waze Connected Citizens Program

MIAMI (June 30, 2016) — Miami-Dade County announced today its new partnership with the Waze Connected Citizens Program (CCP). The program is a two-way data exchange of publicly available traffic information to provide drivers travel suggestions through the least congested routes. This leads to more efficient, safer, and easier commutes that will improve the quality of life for County residents. CCP was first launched in 2014 and has since grown to include 75 partners.

Today, Miami-Dade County joins the ever-evolving platform.

The free, crowdsourced traffic and navigation app is powered by the world's largest community of drivers. With this new partnership, users will be able to see in real-time road closures, traffic delays, and any other issues that might influence mobility.

"We are thrilled to partner with Waze in order to provide our 2.7 million residents with the most accurate, upto-date information for their daily commute," says Miami-Dade County Mayor, Carlos A. Gimenez. "Many of our residents rely on mobile GPS to navigate them safely around the County, and now we can be a part of their ride."

The departments of Transportation and Public Works (DTPW), Information Technology (ITD), and Water and Sewer (WASD) have come together with the shared goal of making mobility a priority. In the near future, the Miami-Dade Police Department (MDPD) will join the collaboration and provide real-time information that will improve traffic conditions. In exchange for the anonymous, user-generated information provided by Waze to Miami-Dade County, the County in turn submits real-time government-reported construction, crash and road closure data to Waze. The end result: a thorough overview of current road conditions today.

"This helps drivers be aware of everything on the road that can affect their trip in real time," says Alice N. Bravo, P.E., Director of Miami-Dade County Department of Transportation and Public Works. "It's certainly a convenient tool that will help improve mobility. It is our hope that everyone will use this kind of information for all of their trips in order to ease congestion."

Find your way with Waze -- and Miami-Dade County.

For more on the Connected Citizens partnership, visit <u>waze.com/ccp</u>. To download the free Waze app for iOS or Android, visit <u>waze.com/get</u>; and to download the free Miami-Dade Transit app, visit <u>miamidade.gov/transit/transit-tracker-app.asp</u>.

BENEFITS

Community

• Minimizes traffic impact associated with WASD Capital Improvement Plan (CIP), Contract Donation, and Maintenance/Repairs projects activities.

WASD

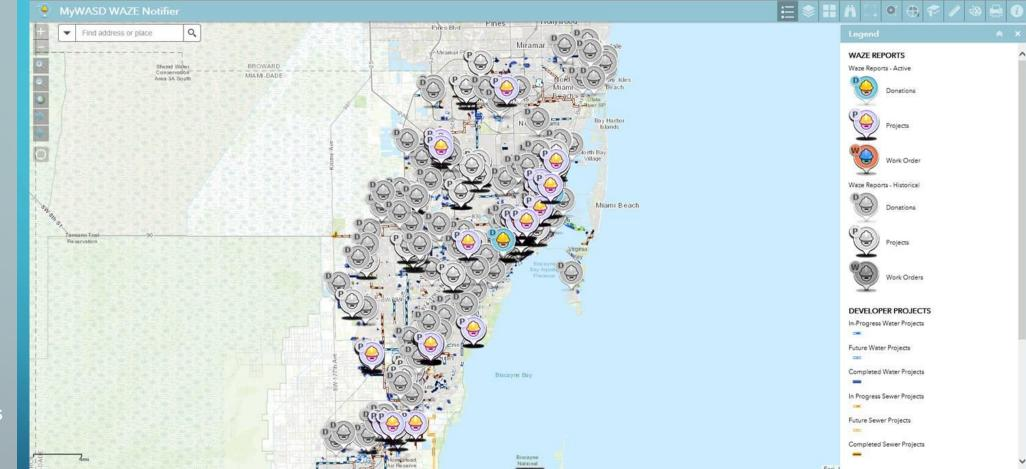
ASD-WAZE NOTIFIER

- Easily track all WASD related construction activities
- Easily track all WASD related road closures
- Easily track all WASD related hazardous road conditions
- Improves CIP (PCTS) project data quality
- Improves Donation project data quality
- Improves Maintenance/Repairs project data quality

Available from intranet to see all:

- Active and
 Historical WAZE
 tickets
- PCTS project
 location and
 detail
- Donation project location and detail
- Water and Sewer infrastructure information
- Retrieve as-builts Use analytical tools to find, select, buffer, intersect, measure
- Create custom sketches

MyWASD WAZE Viewer



http://mywasdgisapps/gis/default.aspx?Map=MyWASDWAZE

PREVIOUS WORKFLOW

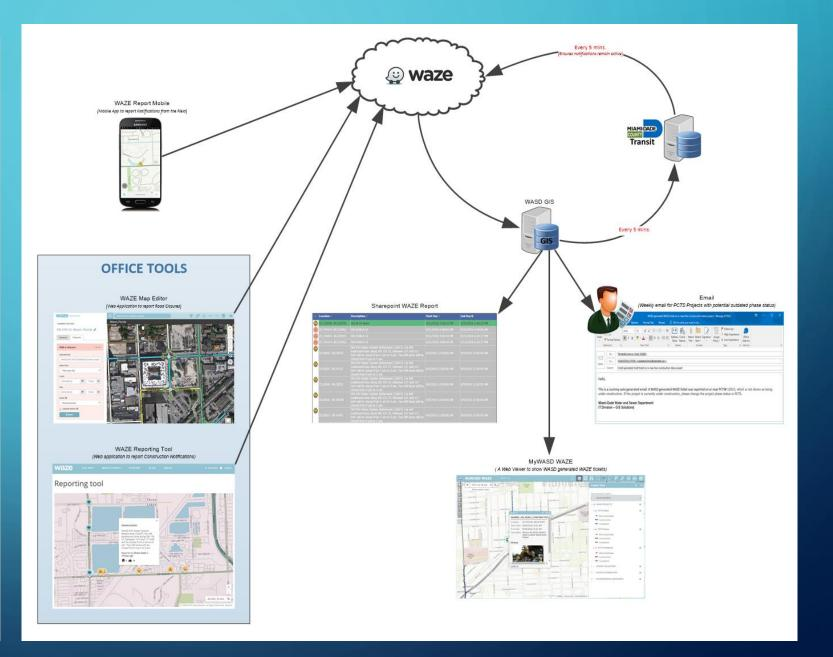
STARTED WITH WAZE MOBILE APP USING FORMATTED COMMENTS

Limitations:

- Notification reports would not persist for the length of the specified work, as the WAZE Mobile App notifications input form does not have input fields for users to specify a notification's timeframe (Range or Recurring).
- The user information is not provided in the RSS feed provided by WAZE.

Solution:

Inspectors had to enter all the information we needed to track, like User Name, Work Hours, Project Number, and Work Description, all inside the WAZE notifications COMMENT field using specific format. Then, WASD services would parse comment, to store information, and RE-SUBMIT notification to WAZE so it would persists for the length of the work specified.



CURRENT WORKFLOW

WASD-WAZE NOTIFIER (SURVEY123 FOR ARCGIS)

Benefits:

- User enters construction duration
- Duration options include continuous or recurring time
- Ticket does not have to be resubmitted to WAZE to persist
- Users enter project number, comment, and take picture of jobsite
- Picture quality does not degrade and contains all image properties including time, size, location, etc. which can be used for other initiatives
- Users do not have to memorize a specific comment format
- Takes less than 1 minute to submit



FIRST TIME USERS

- Request an ArcGIS Online account
- Request to JOIN the Organization Group "WASD Inspectors".
- Download and install Survey 123 from Google Play Store
- Download WASD WAZE Notifier (Survey)
- Begin submitting WAZE Tickets for your jobsite

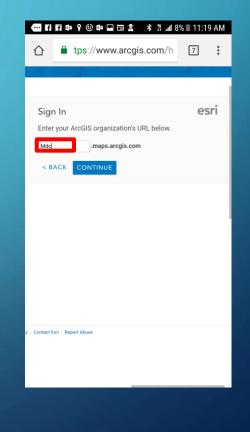
REQUEST AN ARCGIS ONLINE ACCOUNT (FIRST TIME USERS)

			â 📶 76%	11:1	7 AM
	â ://ww	w.google.c	com/sea	1	:
		Goog	le		
arcgi	sonline			×	Q
ALL	NEWS	VIDEOS	BOOKS	IMAG	ES
GIS Home - ArcGIS ArcGIS					
and s) web maps	iIS Online ac today . Mak) .
Sign In					
Arc	GIS	S Online?—	ArcGIS On at-is-agol	line He	lp
that a		o use, creat	ollaborative e, and share		S
ArcG	IS Online	- Esri			

WAZE NOTIFIER

••• F1 F1 💷 Ŷ	🕑 💷 🖃 🛣 🔺 🛱 📶 8% 🗎 11:19 AM	
🖒 🔒 .tp	→ ☆ 🛓 🛈 C	
rcGIS Features Plans Gallery	New tab	
ign In Need an ArcGIS Publ	New incognito tab	
An ArcGIS Public Account is a imited usage and capabilities commercial use only.	Bookmarks	
f you have signed up for an Earl Acco seen given access to an ArcGIS Publi same sign-in credentials for both.	Recent tabs	
_	History	
- 1	Downloads	
_	Share	
_	Find in page	
	Add to Home screen	
	Request desktop site	
	Settings	
	Help & feedback	

Sign In		
Sightin		1-1-1
Need an ArcGIS Public Account?	Sign In Usemane	esri
An ArcGIS Public Account is a personal account with limited usage and capabilities and is meant for non-		
commercial use only.	Password	
CREATE A PUBLIC ACCOUNT	Keep me signed in	
If you have signed up for an Esrl Account, you have automatically been given access to an ArcGIS Public Account and you can use the same sign in credentials for both.	Forgot pasaword? Forgot usemame?	
	0.	_
	Sign in with Sign in with Sign in with	
Exiliant Hep Terro of Dor Print	y Contact Dari Report Alasse	



REQUEST TO JOIN THE "WASD INSPECTORS" GROUP (FIRST TIME USERS)

60 E	O E1 O ≅ 🛱 I⊅ <≤ 12/ Ă I⊅ 🛛 93% 🖹 2:24 PM	🚥 🖬 🖬 💷 🎙 🎯 💷 🖬 🛣 🔺 🐐 🚛 6% 🖺 11:23 AM	D	🕒 🔯 🛱 🚛 91% 💷 2:28 рм	D	🕞 💢 🚟 📶 90% 💷 2:3
× M	liami-Dade County, Florida < : dc.maps.arcgis.com	maps.arcgis.com/home/sea	mdc.maps.a	rcgis.com/home/groi 16	mdc.m	naps.arcgis.com/home/grou
I Jo	ose L. (WA 🔻 🔍	Home Gallery Map Scane Groups Centert Organization			zation	III 🔟 🗏 Muni P 🔍
	Search All Content	Search Q Impention Search				
	Search for Maps	Context Groups Only search in O 1-1af 1 Sorthy Tale v + County Frank				
	Search for Layers	WASD Inspectors WASD Inspectors Cuated May 17,2077 Last splaned. Nay 18, 2017 Venetable by E Organization Today		Join This Group		(1 T)
	Search for Apps	Ventersky For WAZE report System Lar 30 Days Cuttor Renge.		Share		Join a group Your request for membership will be sent to the
	Search for Scenes					group administrator for review. You can check the status of your membership by
	Search for Tools			Details		viewing your notifications,
	Search for Files			Created: May 17, 2017		Submit Request Cancel
	Search for Groups			Viewable by: Organization	Q View.	
				Contributors: Only group owner and managers	er er	
			oup Content	å 18 📓 5		Owner WASDPublisher
24				F1 ¥		WASDFublisher
	Street Maintenance				IconProj	Tags DPublisher
			Ð			

DOWNLOAD SURVEY 123 (FIRST TIME USERS)



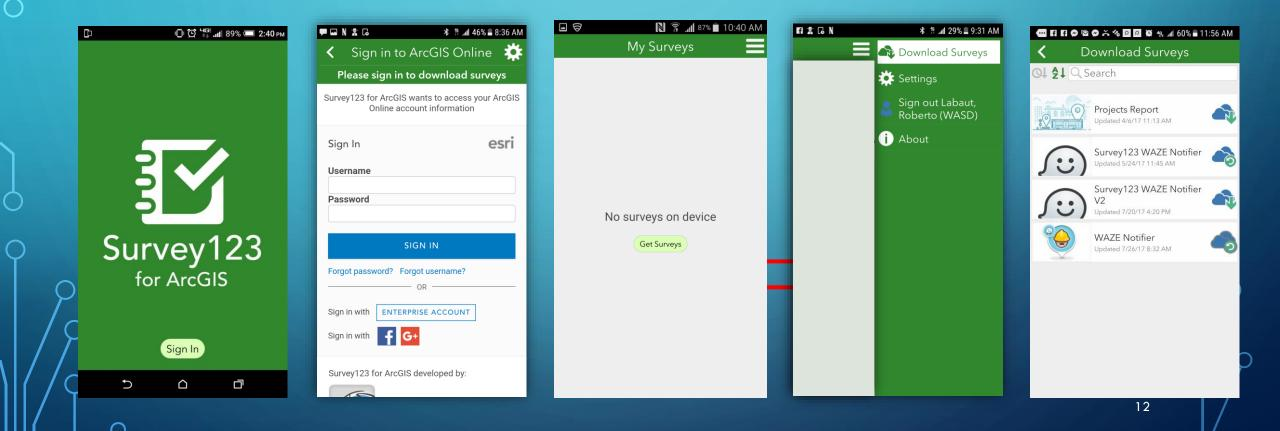
← survey	123		×
Survey	123 for ArcGIS		
Q survey	123		E
Q survey	123 for arcgis		
Q esri su	rvey 123		
u –		SEGA	
Microsoft : Flow- 3.8 * FREE	Wifi Analyser 4.4* FREE	Sonic the Hedgehog 4.6 * FREE	To-De
New + Updated	l Games	м	ORE
R	WARF	MALERIAN ENTY PEALONA	G
Last Day : on Earth:	Star : Wars™: 4.5★ FREE	Valerian: City of 4.1 * FREE	Survi Aren 4.4 *







LOGIN AND DOWNLOAD "WAZE NOTIFIER" SURVEY (FIRST TIME USERS)



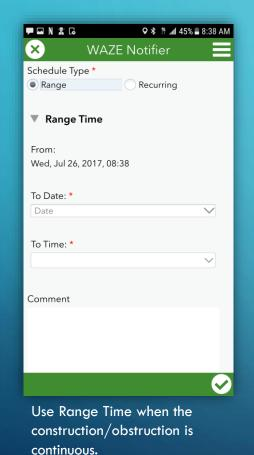
OPEN THE "WAZE NOTIFIER" SURVEY AND BEGIN SUBMITTING WAZE TICKETS FOR YOUR JOBSITE

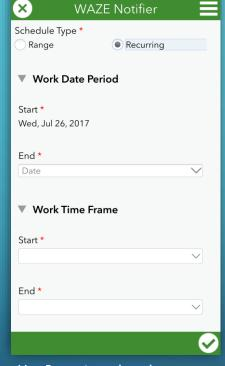
WAZE NOTIFIER

🖬 🗋 🕅 😨 📶 72% 🖬 12:14 PM	🖬 💦 👔 73% 🛑 12:12 PM	₽ ⊠ N ≵ G ♀ % % and 45% ■ 8:38 AM
My Surveys 📃	< WAZE Notifier 📃	🗙 WAZE Notifier 📃
WAZE Notifier	WAZE Notifier WAZE Notifier	Select Report Type * Donations Work Orders Project Number: *
		Schedule Type * Range Recurring
		Range Time
		From: Wed, Jul 26, 2017, 08:38
		To Date: *
		Date
	Collect Start collecting data	To Time: *

SUBMITTING A WASD-WAZE TICKET

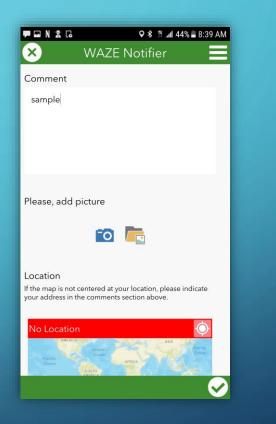
🗭 🖬 N 🛣 🗔

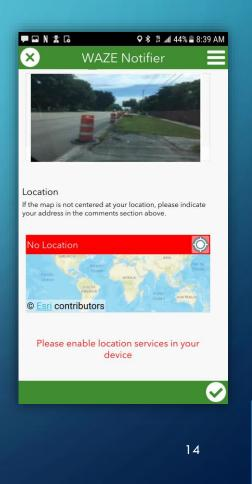




♀ ≵ ♯ 📶 45% 🛢 8:38 AM

Use Recurring when the construction/obstruction is not continuous but reoccurs in specific intervals





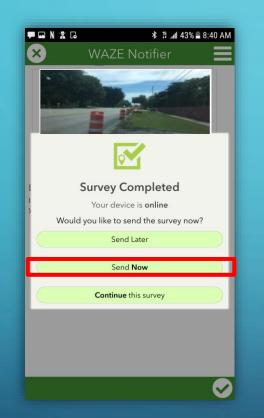
SUBMITTING A WASD-WAZE TICKET



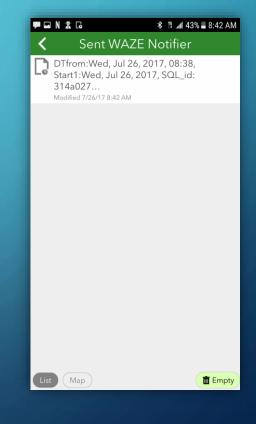
WAZE NOTIFIER

Location If the map is not centered at your location, please indicate your address in the comments section above.





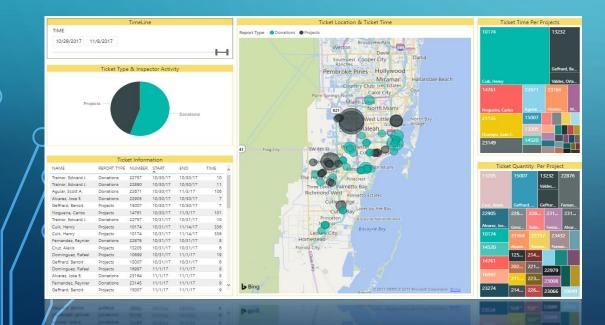




DASHBOARDS AND EMAIL REPORTS

- <u>MyWASD WAZE (Power BI) Dashboard</u>
- <u>MyWASD WAZE (GIS) Dashboard</u>
- Email Report

Email questions to wasdgissolutions@miamidade.gov







From: 8/11/2017 To: 8/18/2017

(Tickets-Informational) These WASD generated WAZE lickets were reported for "Active" Donation Projects during the last 7 days.				
AGR: Number	Name	Date	Proj. Name	
AGR#22181	Aguiar, Scott A.	8/15/2017	SHORECREST APARTMENTS	
AGR#23008	Munoz, Frank	8/15/2017	FP&L TRAINING METHODS CENTER (TMC) DISTRIBUTION SOUTH CAMPUS (DSC)	
AGR#22871	Alvarez, Jose E.	8/15/2017	PROPOSED 12,900 SF CVS & 2458 SFWENDY'S BIRD RD & SW 107 AVE	
AGR#21893	Aguiar, Scott A.	8/16/2017		
AGR#22387	Vega, Darian	8/17/2017		
AGR#22083	Munoz, Frank	8/16/2017		

(Potential Error)

These WASD generated WAZE tickets were reported for "Non Active" Donation Projects during the last week . If the projects are currently under construction, please change the projects phase status.

 AGR: Number
 Name
 Date
 Proj. Name

 AGR#20183
 Munoz, Frank
 8/14/2017
 ARIA ON THE BAY F.K.A. ON THE PARK

 AGR#21993
 Aguiar, Scott A.
 8/14/2017
 EDGEWATER 28 CONDOMINIUM

(Potential Error)

These WASD generated WAZE tickets were reported, but no projects with same agreement number were found within 200 feet. Please verify that the corresponding Donation GIS record has been digitized in the correct location.

AGR: Number	Name	Date
AGR#22717	Vega, Darian	8/14/2017
AGR#22772	Aguiar, Scott A.	8/14/2017
AGR#22580	Trainor, Edward J.	8/16/2017
AGR#22580	Trainor, Edward J.	8/14/2017
AGR#22971	Aguiar, Scott A.	8/14/2017
AGR#22580	Trainor, Edward J.	8/15/2017

Page 1 of 3

RESULTS

- WASD-WAZE NOTIFICATIONS ARE PROVIDED DAILY, HELPING THOUSANDS OF DRIVERS IN MIAMI-DADE COUNTY REACH THEIR DESTINATION USING THE BEST POSSIBLE ROUTES BY DETOURING AROUND WASD CONSTRUCTION PROJECTS.
- LEVERAGING THESE NOTIFICATIONS THE DEPARTMENT HAS CLEANED UP DOZENS OF PROJECT STATUSES AND DIGITIZED MISSING PROJECTS IN GIS. AS MORE FIELD STAFF ARE INCLUDED AS CONTRIBUTORS, WASD WILL BE ABLE TO KEEP ITS CAPITAL IMPROVEMENT PLAN (CIP), CONTRACTOR DONATION PROJECTS, AND MAINTENANCE/REPAIR PROJECTS DATABASE AS ACCURATE AS POSSIBLE.
- THESE NOTIFICATIONS WILL CONTINUE TO IMPROVE TRAVEL ROUTES AND KEEP ALL
 CONSTRUCTION PROJECT RELATED INFORMATION CURRENT.

KEY PARTICIPANTS

ARLYN RULL, (WASD) ASSISTANT DIRECTOR, INTERGOVERNMENTAL AND INTERNAL OPERATIONS, ARLYN.RULL@MIAMIDADE.GOV, (786) 552-8767 MAILYN MUNDI, (WASD) INFORMATION OFFICER, MAILYN.MUNDY@MIAMIDADE.GOV, (786) 552-8199 ROSIE PEREZ, (ITD) ITD DIVISION DIRECTOR, ROSIE.PEREZ@MIAMIDADE.GOV, (305) 596-8672 HECTOR GARNICA, (ITD) COMPUTER SERVICES MANAGER, HECTOR.GARNICA@MIAMIDADE.GOV, (786) 469-5126 GRIFFITH RAWLE (ITD) SYSTEMS ANALYST, RAWLE.GRIFFITH@MIAMIDADE.GOV, (305) 596-8672 JOHN ORDONEZ (ITD) SYSTEM ANALYST / PROGRAMMER 2, JON.ORDONEZ@MIAMIDADE.GOV, (786) 469-5608 NOAM RESHEF (WAZE) NOAMR@GOOGLE.COM TOMER SHTAUBER (WAZE) TOMERSH@GOOGLE.COM

QUESTIONS?

Contact Info

Jose L. Lopez Miami-Dade Water & Sewer Department 3071 SW 38th Ave, Room 331 Miami, FL 33146 786-552-8334 <u>ill@miamidade.gov</u> <u>wasdgissolutions@miamidade.gov</u>