

2022 ESRI USER CONFERENCE

# Demonstrating Branch Versioning Workflows

Justin Muise & Melissa Jarman

# Presentation Assumptions

## Prerequisites

- Understanding of the Versioning model and terminology
- Understanding of GIS Services and ArcGIS REST APIs
  - Feature Services
  - Constructing URLs and interpreting results
- Data already configured
  - Registered as Versioned
  - Published
  - Details at our Technical Workshop

# Architecture


How does Branch Versioning work?

### Service-based architecture

- ArcGIS Pro
  - Calls REST Endpoints
- ArcGIS Enterprise
  - Version Management Server
    - Server Object Extension (SOE)
- Enterprise Geodatabase



# Demos Outline

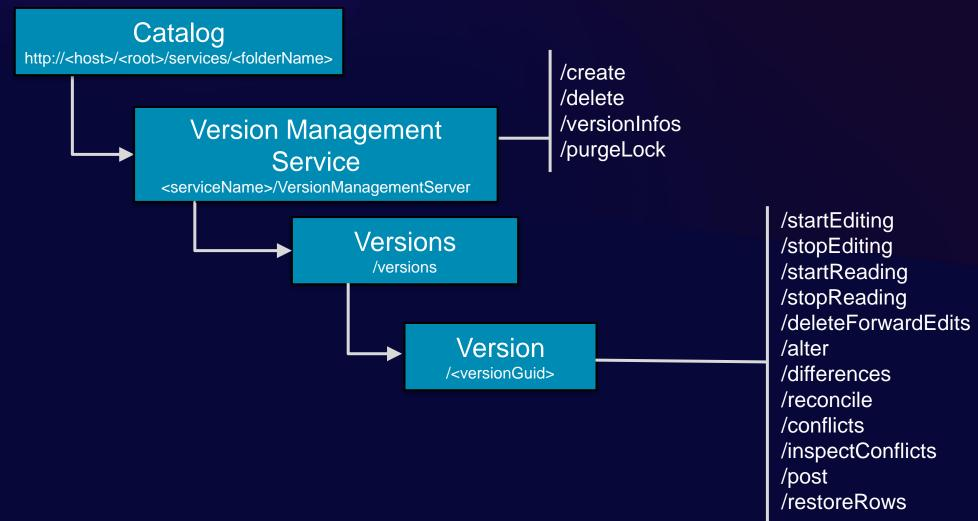






# **REST API**

Version Management Server



# Demos

Justin Muise

# Summary Branch versioning

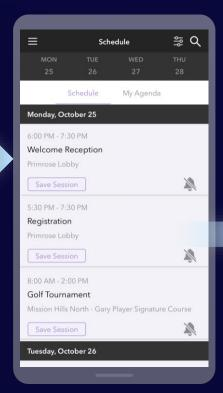
- Service-based versioning model
- REST API

# Please Share Your Feedback in the App

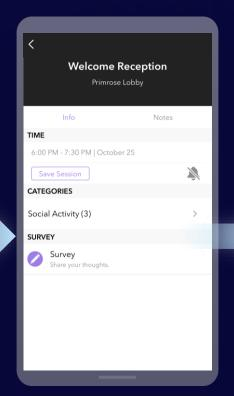
Download the Esri Events app and find your event



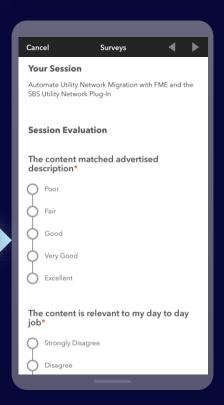
Select the session you attended



Scroll down to "Survey"




Log in to access the survey



## Related sessions and Resources

Branch versioning

- Enterprise Geodatabase: Branch Versioning
  - Thursday 4 PM
- Resources







# Come see us at the expo!

